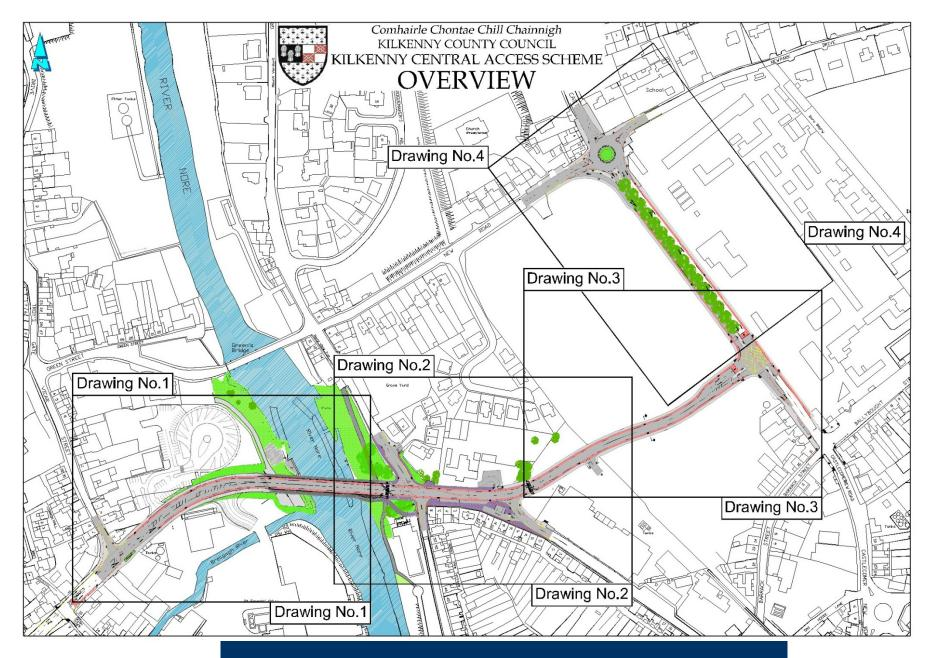
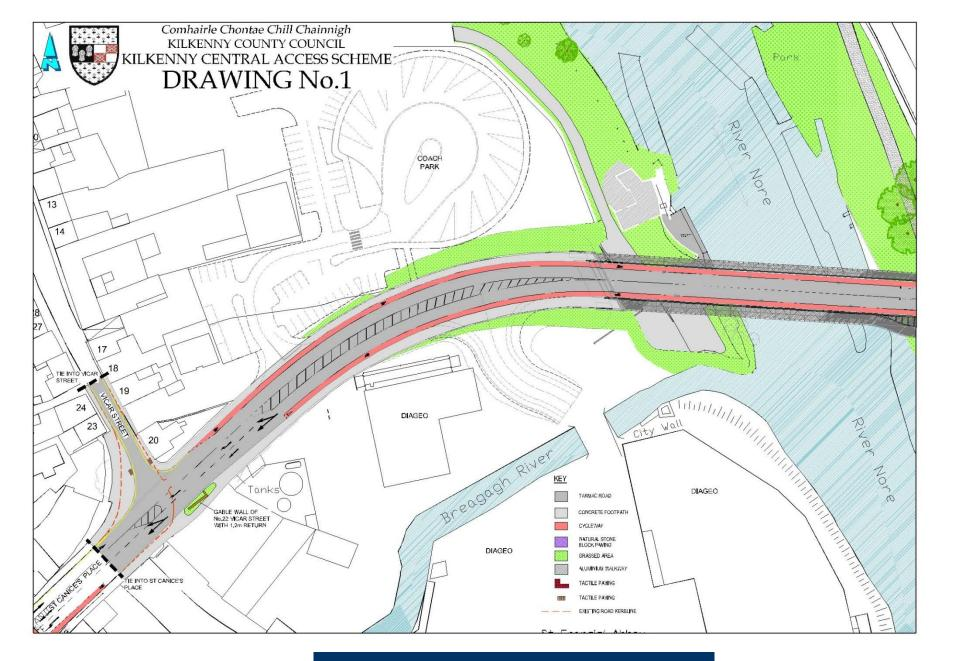
KILKENNY CENTRAL ACCESS SCHEME PUBLIC DISPLAY PRESENTATION OCTOBER 2014

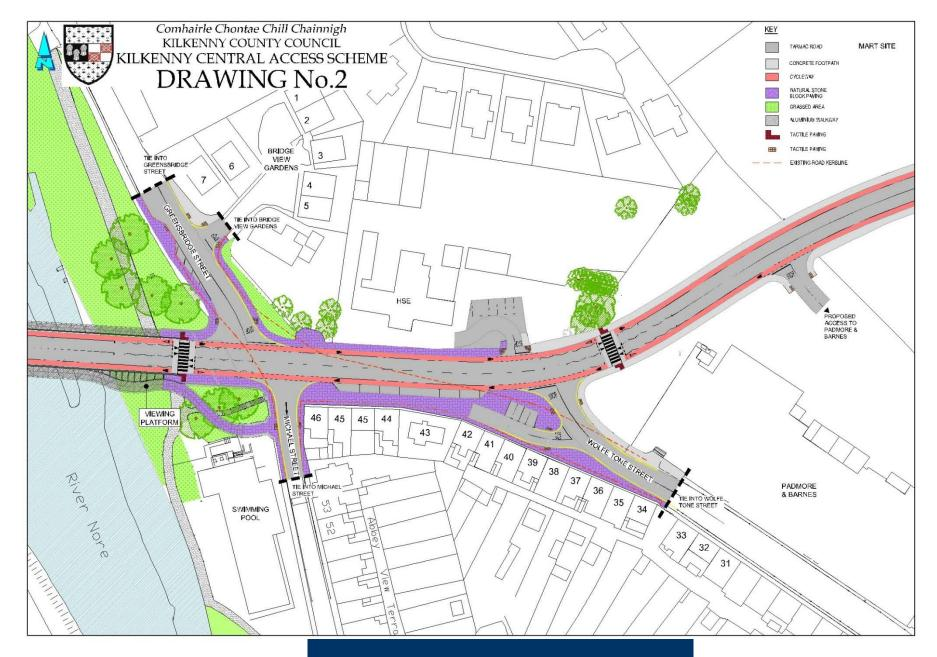


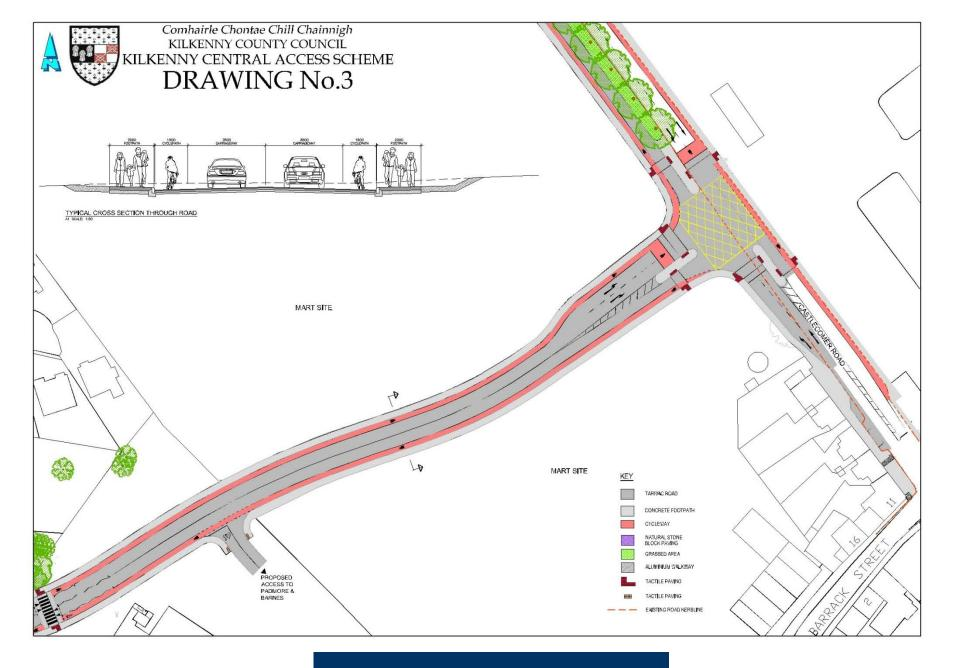
AERIAL VIEW OF KCAS



KCAS OVERVIEW DRAWING

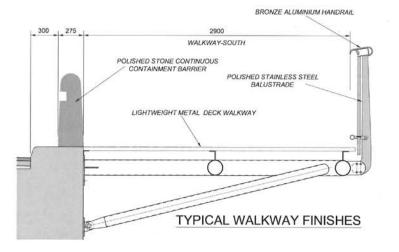




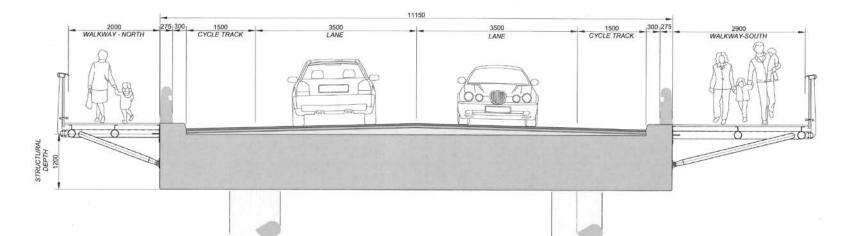


Comhairle Chontae Chill Chainnigh KILKENNY COUNTY COUNCIL DRAWING No.4 KILKENNY CENTRAL ACCESS SCHEME TIE INTO NEWPARK DRIVE NEWPARK DRIVE MILITARY BARRACKS TIE INTO CASTLECOMER ROAD CASTLECOMER ROAD CASTLECOMER ROAD 4 PROPOSED ROUNDABOUT UPGRADE KEY TARMAC ROAD CONCRETE FOOTPATH CYCLEWAY **NEW ROAD** MART SITE NATURAL STONE BLOCK PAVING GRASSED AREA ALUMINIUM WALKWAY TACTILE PAVING TACTILE PAVING TIE INTO NEW — EXISTING ROAD KERBLINE ÷ ROAD

CROSS SECTION OF KCAS BRIDGE



TYPICAL SECTION THROUGH BRIDGE



PICTURE OF MODEL OF KCAS BRIDGE





VIEW FROM GREENS BRIDGE

VIEW FROM PEACE PARK



VIEW FROM PEACE PARK




EXAMPLE OF STAINLESS STEEL BALUSTRADE WITH A BRONZE ALUMINIUM HANDRAIL




VIEW FROM BATEMAN QUAY



VIEW FROM PEACE PARK AT NIGHT



VIEW FROM JOHNS BRIDGE



VIEW FROM CASTLE

GREEN'S BRIDGE POSSIBLE RESTORATION OCTOBER 2014

Green's Bridge


- The Bridge built in 1766 is of national significance and is a protected structure.
- Width of carriageway and forward sight distance are deficient
- Extremely difficult for cyclists particularly at peak travel times.
- The following images show some options for possible refurbishment and improvement in order to cater for pedestrians and cyclists and to restore certain features of the bridge.



Possible Green's Bridge Refurbishment View towards Troysgate



Possible Green's Bridge Refurbishment View Towards New Road



Possible new footpath/cycle way View From The Meadows

Example of possible improvements Example is Carrick-on Shannon